# Combined Counties Football League

### By John Aitken






It was founded in 1922 as the Surrey Senior League and was renamed in 1978 to the Combined Counties League. Initially, the league was a single division, but it consists now of 64 teams in three divisions: Premier Division North, Premier Division South and Division One.

The Premier Divisions North and South are two of sixteen recognised leagues to form the ninth level of the English football league system (known as Step 5 of the National League System), and Division One is one of twenty four teams recognised leagues at level 10 (known as Step 6 of the National League System). The Combined Counties Football League is a feeder to the Isthmian League and the Southern League or are relegated from Division One to the Middlesex County League, Surrey Elite League or Thames Valley Football League Premier Division.

- 2 Combined Counties Premier Division North
- 36 **Combined Counties Premier Division South**
- 64 **Combined Counties League Division One**



The symbols are:

### **Combined Counties Premier Division North**

- Page Team
- 3 Abingdon United5 Amersham Town
- 5 Amersham Town 6 Ardley United
- 7 Ashford Town (Middlesex)
- 9 British Airways
- 10 Broadfields United
- 11 Burnham
- 13 Edgeware & Kinsbury
- 15 Harefield United
- 17 Hilltop
- . 18 Holyport
- 20 Kidlington
- 22 Milton United
- 23 North Greenford United
- 25 North Leigh
- 27 Reading City
- 28 Virginia Water
- 30 Wallingford & Crowmarsh
- 32 Windsor & Eaton
- 33 Wokingham Town

### **Combined Counties Premier Division South**

- Page Team
- 36 Abbey Rangers
- 37 Alton
- 38 Bagshot Lea
- 39 Balham
- 40 Camberley Town
- 41 Chipstead
- 43 Cobham
- 44 Corinthian Casuals
- 45 Epsom & Ewell
- 47 Eversley & California
- 49 Fleet Town
- 50 Guilford City
- 52 Horley
- 53 Knaphill
- 55 Redhill
- 56 Sheerwater
- 57 Sutton Common Rovers
- 59 Tadley Calleva
- 60 Thatcham Town
- 62 Tooting & Mitcham

### **Combined Counties Premier Division One**

- Page Team
- 64 Bedfont
- 65 Berks County

67	Brooks House		
68	Chalfont St. Peter		
70	Colliers Wood		
71	FC Deportivo Galicia		
72	Hillingdon Borough		
74	Holmer Green		
76	Langley		
78	London Sumari Rovers		
79	Malesey		
81	Oxhey Jets		
83	Penn & Tylers Green		
84	PFC Victoria		
86	Rising Ballers Kensington		
88	Sandhurst Town		
89	Sporting e Benfica		
91	Spartan Youth		
92	Spelthorne Sports		
93	Staines & Lammas		
95	Wembley		
97	Westside		
98	Windsor		
100	Woodley United		



# **Combined Counties Football League**

# **Premier Division North**

This is a Level 9 Division on the Pyramid or Step 5 on the National League System leading to the Southern League Central Division One.

# **Abingdon United**

Ground: Northcourt Road, Abingdon, OX14 1PL Telephone: 01235 203203 Nickname: The U Founded: 1946 Capacity: 2,000 (160 Seats) Year Ground Opened: 1946 Shirt Sponsors: HPS Kit Manufacturer: Joma First Team Colours: Blue & Yellow Shirts, Yellow Shorts, Yellow Socks Second Team Colours: All Blue Shirts, Shorts, Socks Programme: £2



Driving to the Ground



Take Junction 9 of the M40 and take the A41 to Oxford and take the Southern By-pass to Abingdon then leave the A34 at Abingdon then take a left into Oxford Road and the ground is on the right at first set of traffic lights.



From the A34 follow the signs for the Abingdon Town Centre and then at the lights turn right onto the Oxford Road and the ground is on left after one mile.



Train to **Radley Railway Station** then walk down to the bus stop and take the **Oxford Bus Company 35 bus** to Radley Road and Norman Avenue then walk ten minutes to the ground. When you get off the bus turn left into Norman Avenue and walk up to the end then turn right into Oxford Road and take the second on your left just past the Boundary House pub at the lights into Northcourt Road the ground is on the left within 3 yards

Admission

Adults £8.00 Concessions £6.00 Under 16 Free

# Amersham Town

Ground - Spratleys Meadow School Lane Amersham HP7 0EJ Telephone – 01494 727428 Nickname: Magpies Founded: 1890 Capacity: 1,500 (100 Seated) Year Ground Opened: 1920 Shirt Sponsors: EFES Wine & Tapas Bar Kit Manufacturer: Joma First Team Colours: Black & White Shirts, Black Shorts, Black Socks Second Team Colours: Yellow & Black Shirts, Black Shorts, Black Socks Programme: £2

# **Driving to the Ground**



Take the M25 to junction 18 and take a right for the north and from the South take a left for the A404 and at the first roundabout go straight on the third exit and the next followed by first exit at the next and straight on at the next roundabout and at the double mini roundabout take the first exit and straight on at the next two roundabouts on Sycamore Road and cross the railway bridge in to Rectory Hill and at the next roundabout take the second exit into School Lane and the ground is on the left.



# Public Transport



13 minutes

Train to **Amersham Railway Station** then turn right out of the main entrance and take first left then at the lights at the bottom of Rectory Hill take a left into School Lane and the ground is 300 yards on your left.



### **Admission Price**

Adults £8.00 Concessions £6.00 Under 16 Free



Ground – The Playing Fields Oxford Road Ardley OX27 7NZ Telephone - 07711 009198 Nickname: The United Founded: 1945 Capacity: 1,100 (100 Seats) Year Ground Opened: 1947 Shirt Sponsors: Nolan Oils, Shankils Kit Manufacturer: Macron First Team Colours: Blue Shirts, White Shorts, White Socks Second Team Colours: All Yellow Shirts, Shorts, Socks Programme: £2



Driving to the Ground



From the North take the M40 till junction 10 and at the end of the slip road and at the roundabout take the third exit then go straight on at the lights and at the next roundabout go straight onto the B430 and then take the first right and the ground is 10 yards on your right.



From the South take the M40 till junction 10 and at the end of the slip road take the first exit at the roundabout, cross the motorway keeping in the right-hand lane follow signs for B430. Take the first right and the ground is 10 yards on the right.



Main Stand

### **Public Transport**







81

Train to **Bicester village Railway Station** then walk out and take the Stagecoach Oxfordshire H5 bus to Pioneer Square then walk over to Stop 11 and take bus **ABILITY Northants 81 bus** to the White Lion cross the road and walk through the parking lot and the ground is in front of you.

Admission

Adults £8.00 Concessions £6.00 Under 16 Free

# Ashford Town (Middlesex)

Ground - Robert Parker Stadium, Short Lane Stanwell TW19 7BH Telephone: 01784 245908 Founded: 1954 Capacity: 3,000 (250 Seated) Team Nickname: The Tangerines Year Ground Opened: 1986 Shirt Sponsors: Elite Kit Manufacturer: Errea First Team Colours: All Orange Shirts, Shorts, Socks Second Team Colours: blue & White Shirts, White Shorts, White Socks Programme: £3



# Driving to the Ground



Take M25 to Junction 13 then leave motorway to join A30 towards London then stay on A30 through Crooked Billet Roundabout and go towards Ashford Hospital. Then after passing hospital at a large crossroads, stay on A30 and take the third left hand turn by the blue footbridge over the road into Short Lane. Ground is signposted from main road with the ground is about quarter of a mile on the right-hand side (Signposted) down Short Lane.



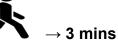


Take the **Underground to Hatton Cross** then walk out and take the **London 490 Bus** to Sealand Road then walk back to the Southern Perimeter Road cross over then take a left over the bridge into Bedfont Road then take the first left into Long Lane and the ground is on the left after 200 yards.









Train to **Heathrow Terminal Four Railway Station** then walk up and take the **London Bus 490 bus** to Sealand Road then walk back to the Southern Perimeter Road cross over then take a left over the bridge into Bedfont Road then take the first left into Long Lane and the ground is on the left after 200 yards.

Admission

Adults £8.00 Concessions £6.00 Under 16 Free

# **British Airways**

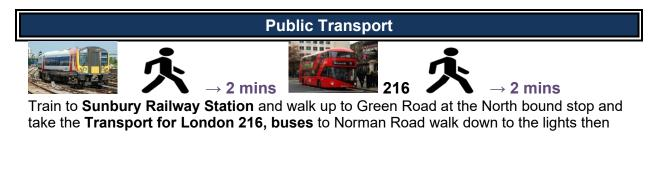
Ground - Spelthorne Sports Club, 296 Staines Road West, Ashford Common, TW15 1RY Telephone - 01932 783625 Founded – 1974 Capacity: 1,500 (50 Seated) Team Nickname: The As Year Ground Opened: 1922 (Spelthorne Sports FC) Shirt Sponsors: Fowler Kit Manufacturer: Pendle First Team Colours: Blue Shirts, Blue Shorts, White Socks Second Team Colours: All Red Shirts, Shorts, Socks Programme: £2



# **Driving to the Ground**



Take the M25 to Junction 12 and join the M3 and then exit junction 1 on the M3 then at the roundabout take the first exit and the ground is 300 yards on the left and the entrance is just past the bus stop with a moderate amount of parking.



cross the road turn right and the ground is on the right around 250 yards turn left and the ground is on the left.



Admission

Adults £8.00 Concessions £6.00 Under 16 Free

# **Broadfields United**

Ground - Tithe Farm Sports and Social Club 151 Rayners Lane Harrow HA2 0XH Telephone: 0208 868 8724 Nickname: The Fighting Cocks Founded: 1993 Capacity: 2,000 (150 Seated) Year Ground Opened: 1933 (Rayners Lane FC) Shirt Sponsors: O'Neil Brennan, Fire & Ice Kit Manufacturer: Adidas First Team Colours: Blue Shirts, Blue Shorts, White Socks Second Team Colours: All Yellow Shirts, Shorts, Socks Programme: £2

# Driving to the Ground



Take the M40 (A40) then take the slip road for the A312 Northholt and take the first exit onto Church Road and at Northolt fire station roundabout take the first exit following the A312 and after the railway bridge take a left into Alexandria Lane and at Eastcote cross lights take a right into Eastcote Lane and at the roundabout take the first exit onto Rayners Lane the ground is on the left after 400yards.



### **Public Transport**



Take the Underground to **Rayners Lane Underground Station** and take a right walk past Harrow Sports Centre down Alexandra Road then take the third left into Clitheroe Street then take the fourth left into Rayners Lane and the ground is on the right after 50 yards.

# **Admission Price**

Adults £8.00 Concessions £6.00 Under 16 Free

# Burnham

Ground – 1878 Stadium, the Gore, Wymers Wood Road, Burnham, SL1 8JG Telephone: 01628 668654 Founded: 1874 Capacity: 2,500 (300 Seated) Team Nickname: The blues Year Ground Opened: 1878 Shirt Sponsors: Brooklyn Finance Kit Manufacturer: Surridge First Team Colours: Blue Shirts, White Shorts, White Socks Second Team Colours: All Red Shirts, Shorts, Socks Programme: £2

**Driving to the Ground** 



From junction 7 of the M4 you need to take a left turn at the roundabout onto the A4 (Signposted Maidenhead). You will go straight on through a set of traffic lights and when you reach a roundabout with a Sainsbury's Superstore on your left you turn right into Lent Rise Road.

Follow this road through the traffic lights, under the railway bridge, over the double mini roundabouts passing the petrol station on your right, past the Brickmakers Arms on the right, past The Pheasant pub on your left, straight through the double roundabouts and then fork right into Wymers Wood Road. Look for the sign Pines Hotel. The entrance to the ground is 50 yards on the right after turning into Wymers Wood Road.



The new Stand at The Gore Ground



From junction 2 of the M40 follow the A355 to Slough and take a right turn onto the A4. When you reach the roundabout with M4 signposted to the left follow the directions above and it is not advisable to take any short cuts cross country from the M40(J2) as Dropmore Road is impassable for coaches or mini-buses as it has a height limit 13'3".

### **Public Transport**





Take South Western train to **Burnham Railway Station** and walk up the lane then take a left and walk up the hill till the junction and take a slight left into Burnham Lane walk for about 600 yards at the lights walk straight on into Hog Fair Lane and continue on Britwell Road then continue on Gore Road at the end of the road at the double mini roundabout take a right into Taplow Road then about 30 yards down the road then take a right the ground is about 30 yards on the right.



Take the train to **Taplow Railway Station** walk out onto Bath Road and get the east bound **Thames Valley 53 bus** going to Wrexham Park Hospital and get off at the corner of Bredward

Close and Gore Road and at the end of the road at the double mini roundabout take a right into Taplow Road then take the first right the ground is about 30 yards on the right. This bus runs every hour 13.29 and 14.29 hrs.

Admission

Adults £8.00 Concessions £6.00 Under 16 Free

# Edgware & Kingsbury

Ground – Silver Jubilee Park, Townsend Lane, Kingston, NW9 7NE Telephone - 01895 672900 Founded: 1939 Capacity: 2,000 (300 Seated) Team Nickname: The Wares Year Ground Opened: 1953 (Kingston Town FC) Shirt Sponsors: Infinity Kit Manufacturer: S66 Sportswear First Team Colours: Green & White Quarters Shirts, Green Shorts, Green & White Socks Second Team Colours: Pink & White Quarters Shirts, Pink Shorts, Pink & White Socks Programme: £2



# Driving to the Ground



From the M1 at the end take the right fork and get in the left lane and at the roundabout take the third exit onto the A5, towards Edgware, through West Hendon, to the junction with Kingsbury Road (Red Lion public house on corner) and then turn into Kingsbury Road and Townsend Lane is the third turning on the left, at the top of the hill and the ground is in the bottom left hand corner of the Silver Jubilee Park.



From the M4 leave at 4B then join the M25 take junction 16, exit onto M40/A40 and continue to Hanger Lane then take the second left onto the North Circular Road and at Nearsden take a left on to A4088 for Kingsbury and continue up the A4088 to the roundabout just past BP Black Bird there take the second exit onto Salmon Street and at the next roundabout take the second exit onto Tudor Gardens and first exit at the next roundabout.

Then continue up Church Lane and at the next take the second exit on to Wood Lane and then first left into Kingsmead Avenue then take a left into Townsend Avenue and then first right and the ground is at the top of the lane on the left





From the M25 then join the A282 and continue then leave for the A13 Dagenham & Thurrock and at Mars Dike Interchange take the second exit onto the A13 and after ten miles take the exit for A12 & North Circular and at the roundabout take the third exit onto the North Circular and continue to Brent Cross there exit and get in the left lane and at the roundabout take the third exit onto the A5, towards Edgware, through West Hendon, to the junction with Kingsbury Road (Red Lion public house on corner) and then turn into Kingsbury Road and Townsend Lane is the third turning on the left, at the top of the hill and the ground is in the bottom left hand corner of the Silver Jubilee Park and the ground is at the top of the lane on the left





Train to **Hendon (Thameslink) Rail Station** and then **London Transport Buses 83 Bus** to Hendon Magistrates Court turn left into Goldsmith Avenue walk down to the park for the sign of the bowling club then turn left up the lane and the ground is on the left (avoids walk up & down a steep hill), at the top of the lane on the left

Admission

Adults £8.00 Concessions £6.00 Under 16 Free

# Harefield United

Ground – Preston Park, Breakspere Road North, Harefield, UB9 6NE Telephone: 01895 823474 Nickname: The Hares Founded: 1868 (Harefield Victoria FC (1868) merged in 1934 with Harefield FC (1900) to become United) Capacity: 1,200 (200 Seated) Year Ground Opened: 1868 (Harefield Victoria FC) Shirt Sponsors: C & G Scaffolding Kit Manufacturer: In House First Team Colours: Red & Black Shirts, Black Shorts, Red & Black Socks Second Team Colours: White & Black Shirts, Black Shorts, White & Black Socks Programme: £2

# **Combined Counties Football League**



**Driving to the Ground** 



From the M40 continue onto the A40 then take the B467 exit and at the roundabout take the first exit and go straight on at the next roundabout and straight on at the next roundabout and continue on the road and as you enter Harefield the ground is on the left with small car park

Public Transport				
JOIN →	بغ <sub>4 minutes</sub>	$\rightarrow$ 331 $\rightarrow$	ب 2 minutes	

Train to **Northwood Railway Station** then go out of the main entrance and from Stop A take the **Transport for London 331 bus** to The Green then take the first right into Breakspere Road North and the ground is on the right 150 yards past the cricket ground.

Admission Price

Adults £8.00 Concessions £6.00 Under 16 Free

# Hilltop

Ground - Silver Jubilee Park, Townsend Lane, Kingston, NW9 7NE Telephone - 01895 672900 Founded – 2005 Capacity: 3,500 (200 Seated) Team Nickname: Tops Year Ground Opened: 1953 (Kingston Town FC) Shirt Sponsors: One to One Kit Manufacturer: Nike First Team Colours: Blue Shirts, White Shorts, White Socks Second Team Colours: All White Shirts, Shorts, Socks Programme: £2

# Driving to the Ground



From the M1 at the end take the right fork and get in the left lane and at the roundabout take the third exit onto the A5, towards Edgware, through West Hendon, to the junction with Kingsbury Road (Red Lion public house on corner) and then turn into Kingsbury Road and Townsend Lane is the third turning on the left, at the top of the hill and the ground is in the bottom left hand corner of the Silver Jubilee Park.





From the M4 leave at 4B then join the M25 take junction 16, exit onto M40/A40 and continue to Hanger Lane then take the second left onto the North Circular Road and at Nearsden take a left on to A4088 for Kingsbury and continue up the A4088 to the roundabout just past BP Black Bird there take the second exit onto Salmon Street and at the next roundabout take the second exit onto Tudor Gardens and first exit at the next roundabout.

Then continue up Church Lane and at the next take the second exit on to Wood Lane and then first left into Kingsmead Avenue then take a left into Townsend Avenue and then first right and the ground is at the top of the lane on the left





From the M25 then join the A282 and continue then leave for the A13 Dagenham & Thurrock and at Mars Dike Interchange take the second exit onto the A13 and after ten miles take the exit for A12 & North Circular and at the roundabout take the third exit onto the North Circular and continue to Brent Cross there exit and get in the left lane and at the roundabout take the third exit onto the A5, towards Edgware, through West Hendon, to the junction with Kingsbury Road (Red Lion public house on corner) and then turn into Kingsbury Road and Townsend Lane is the third turning on the left, at the top of the hill and the ground is in the bottom left hand corner of the Silver Jubilee Park and the ground is at the top of the lane on the left.





Train to **Hendon (Thameslink) Rail Station** and then **London Transport Buses 83 Bus** to Hendon Magistrates Court turn left into Goldsmith Avenue walk down to the park for the sign

of the bowling club then turn left up the lane and the ground is on the left (avoids walk up & down a steep hill), at the top of the lane on the left

**Admission Price** 

Adults £8.00 Concessions £6.00 Under 16 Free



Ground – Summerleaze Village, Westmead, Maidenhead SL6 8SP Telephone: 07702 369708/ 07786 167949 Nickname: The Port Founded: 1934 Capacity: 1,500 (170 Seats) Year Ground Opened: 2005 Shirt Sponsors: Mega, Coombes Accountants Kit Manufacturer: Nike First Team Colours: Red Shirts, Green Shorts, Green Socks Second Team Colours: All Yellow Shirts, Shorts, Socks Programme: £2



### Driving to the Ground

Take the A404 to Bisham Abbey Roundabout and from the south take the third exit and from the north take the first exit onto the A308 and then take first left at the Fuzz Pratt Secondary School into Gardener Road (B4447) towards Cookham after 400 yards turn right into Ray Mill Road West, at the T-junction turn left into Blackamoor Lane and as road bends sharply you will see the entrance to the ground on left, signposted Holyport FC.

# **Combined Counties Football League**

Please observe speed limit down track to the ground and please note a new electric gate has been installed at the entrance to Summerleaze, it will automatically open upon approach on match days.



### Public Transport



Take the train to **Fuzz Platt Railway Station** which has a hourly service as there are no buses go to the ground, you walk up to Harrow Lane then turn right then at the mini roundabout cross the road turn right and then take first left into Moor Lane and continue into Town Moor Lane then you will see the sign for Town Moor take the path right across the moor this will take you onto Blackmoor Lane then take the path on the left and follow it left for the football ground. The train are at 13.25 and 14.25 from Maidenhead Railway Station.

Adults £8.00 Concessions £6.00 Under 16 Free

# **Kidlington**

Ground – Yarnton Road Kidlington, OX5 1AT Telephone - 01865 841526 Founded: 1904 (Histon Institute FC) Capacity: 4,300 (1,700 Seated) Team Nickname: The Stutes Year Ground Opened:

Shirt Sponsors: CHP Electrical, Parker Contract Cleaning Kit Manufacturer: Joma First Team Colours: Green & White Shirts, Green Shorts, Green & White Socks Second Team Colours: Red & White Shirts, Red Shorts, Red & White Socks Programme: £2



### **Driving to the Ground**



Take the M40 to junction 9 from the north its third exit at the roundabout and first exit onto the A34 then take the exit for Kidlington and at the roundabout take the first exit onto Bicester Road and at the Kings Arms turn right back onto the Bicester Road and at the end take a right onto the Oxford Road and take the second left onto Yarton road and the ground is on the left after about 100 yards.



# **Public Transport**



Train to **Oxford Parkway Railway Station** and walk over to the park and Ride at the Station and take **Stagecoach in Oxfordshire 2 bus** to Broad Close/Yarnton Road and the entrance to the ground is on the left after about 100 yards.

Admission

Adults £8.00 Concessions £6.00 Under 16 Free

# **Milton United**

Ground - Potash Lane, Mitchell Way, Milton Heights OX13 6AG Telephone: 01235 832999 Nickname: The Miltonians or Militia Founded: 1909 Capacity: 1,300 (100 Seats) Year Ground Opened: 2005 Shirt Sponsors: Beefeater, H&H Kit Manufacturer: Nike First Team Colours: Claret & Blue Shirts, Blue Shorts, Claret & Blue Socks Second Team Colours: All Blue Shirts, Shorts, Socks Programme: £2

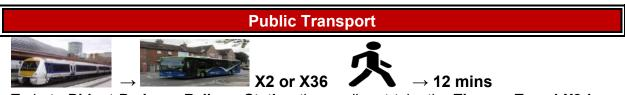


### Driving to the Ground



From the south take junction 13 of M4 and take the first left and then exit A34 at Milton, then take A4130 towards Wantage approximately 200 metres turn first left then right into Milton Hill with the ground 400 metres on the left.

From the North take the signs for the A4130 at the lights and take the third exit at the roundabout pass Mc Donals onto the A4130 onto the A4130 towards Wantage approximately 200 metres turn first left then right into Milton Hill with the ground 400 metres on the left.



Train to **Didcot Parkway Railway Station** then walk out take the **Thames Travel X2 bus** from stop R1 to Milton Heights Turn then walk back turn right into Trenchard Lane then first right into Milton Hill with the ground 400 metres on the left then take a left into Mitchell and then on left take the lane to the ground which is on the left.



### Admission

Adults £8.00 Concessions £6.00 Under 16 Free

# North Greenford United

Ground – Berkley Fields, Berkeley Avenue, Greenford UB6 0NX Telephone: 020 8422 8923 Nickname: The Blues Founded: 1944 Capacity: 2,000 (270 Seats) Year Ground Opened: 1945 Shirt Sponsors: Hazelgreen Kit Manufacturer: Joma First Team Colours: Blue Shirts, White Shorts, White Socks Second Team Colours: All Orange Shirts, Shorts, Socks Programme: £2



### Driving to the Ground



From the West Take the M40 and take the sign for Greenford and at the roundabout take the first left into Greenford Road and from the east take the sign for Greenford and at the roundabout take the third exit into Greenford Road and cross the canal and take the first right after this into Berkley Avenue and at the bottom is a path on the right for the ground.



# **Public Transport**



Train to **Greenford Railway Station** turn right out of the station down Oakfield Lane to Railway Pub take a right into Rockware Avenue and then take the first left into Greenford Road then take the second right into Berkley Avenue and at the bottom is a path on the right for the ground.

Admission

Adults £8.00 Concessions £6.00 Under 16 Free

# **North Leigh**

Ground: Eynsham Hall Park Sports Ground, North Leigh, OX29 6PN, Telephone: 01993 881427 (Match days only) Founded: 1908 Capacity: 2,000 (175 Seated) Team Nickname: Millers Year Ground Opened: 1908 Shirt Sponsors: Listers, DH building Services Oxford Kit Manufacturer: Kappa First Team Colours: Yellow & Black Shirts, Black Shorts, Yellow & Black Socks Second Team Colours: All White Shirts, Shorts, Socks Programme: £2



Gordon

# **Driving to the Ground**



From the East take junction 10 and follow the signs for A41/ Oxford then follow it to Oxford then exit the A41 toward Oxford/ Evesham/ London/ Cheltenham/ A40 and then At the roundabout, take the 2nd exit onto Woodstock Rd/ A44 At the next roundabout, take the fifth exit onto the Northern By Pass Rd/ A40 then continue to follow the A40 and go through 1 roundabout and as you enter Eynsham take the sign for Freeland up Cuckoo Lane. Then part way up takes a left at the Signpost for North Leigh then after 500 yards take a right at the signpost then at the end take a right into Witney Road. The entrance (which is signposted) is on the left before the entrance to Eynsham Hall Park.

From the west leave the M5 at junction 11A, take the A417 exit to Cirencester and from the south at the roundabout take the 1st exit onto the A417 ramp to Oxford and Cirencester from the North join the A417 at this junction and then at Crickley roundabout take the first exit onto the A436 and go through two roundabouts. At Shipton Golf Club take a right onto the A40/ Stow/ Oxford and take the road to Eynsham take the sign for Freeland at the bus stop go up Cuckoo Lane. Then part way up takes a left at the Signpost for North Leigh then after 500 yards take a right at the signpost then at the end take a right into Witney Road.



### **Public Transport**



Train to **Harnbourgh Railway Station** then walk a few yards to the Bus Stop and take the **Stagecoach in Oxfordshire S7 bus** and get off at Park Road then walk back cross the road and at the end take a left and the entrance to the ground is across the road, then walk up the path through the wood and the ground is in front of you.



Adults £8.00 Concessions £6.00 Under 16 Free

# **Reading City**

Ground – Rivermoor Stadium, Scours Lane Tilehurst Reading RG30 6AY Telephone - 07918 880777 Nickname: City Founded: 2001 Capacity: 2,000 (160 Seats) Year Ground Opened: 2001 Shirt Sponsors: Parker Residential Sales and Letting Kit Manufacturer: Adidas First Team Colours: Blue Shirts, White Shorts, White Socks Second Team Colours: All Yellow Shirts, Shorts, Socks Programme: £2



# Driving to the Ground



Come off Junction 12 of the M4 head along the A4 towards Reading, take a left onto Langley Hill and follow it all the way up onto Park Lane, continue onto School Road past the Tilehurst shops and then down onto Kentwood Hill. At the bottom of the hill take a right onto the Oxford Road towards Reading and just past the Waitrose Shop you need to take a left into an industrial estate and under the railway bridge and the ground will be in front of you to your right.



**Public Transport & Walking** 



Train to **Reading Railway Station** then walk straight up to Friar Street, Stop EN and get **Reading Bus Sky buzz 16 bus** to Norcot, 781 Cold Store and its 6 minutes to the ground. You walk back and turn left into Scours Lane over the Railway Bridge and turn right and the end of the lane is the ground.

 $\rightarrow$  6 mins

Admission

Adults £8.00 Concessions £6.00 Under 16 Free

# Virginia Water

Ground - Arbour Park Stoke Road Slough, SL2 5AY Telephone: 01494 676868 Nickname: The Water Founded: 1900 Capacity: 3,500 (200 Seated) Year Ground Opened: 2021 (Slough Town FC) Shirt Sponsors: RFI Fencing, Dibs Distribution Kit Manufacturer: Macron First Team Colours: Green & White Shirts, Green Shorts, Green & White Socks Second Team Colours: Red & White Shirts, Red Shorts, Red & White Socks Programme: £2

# Driving to the Ground



From the M4 take exit at Junction 6 and then head towards Slough on theA355, go straight through roundabout until you reach main set of lights. (A4) then turn right and head east towards Slough Town Centre on the A4 for approx. two miles. At main set of lights turn left onto B416 signposted for slough cemetery & crematorium then follow this road you will go through several sets of lights an Arbour Park will be on your right.





From the M40 exit at Junction 2 and follow the A355 towards Slough and then take a left turn onto Parish Lane at The Indian Courtyard Restaurant and follow this road until it ends, turn right onto Windsor Road (B416) and follow this road until you reach a mini roundabout, take the second exit towards Slough Cemetery & Crematorium with Arbour Park will be on your left.



### Public Transport & Walking



Take train to **Slough Railway Station** then turn right out of the station and walk 100 yards to the Bus Station and from bay 13 take the **Redline WP1 bus** to Stoke Road at Shaggy Calf Lane then a walk to the ground on your right

Admission

Adults £8.00 Concessions £6.00 Under 16 Free



**Ground**: Wallingford Sports Park, Hithercroft Road, Wallingford OX10 9RB **Telephone**: 07876 805679

Nickname: The Wally or Town

**Founded:** 1922 (Merger of Wallingford Town and Wallingford United in 1934 to form AFC Wallingford who merged with Crowmarsh Youth in 2022 to form Wallingford and Crowmarsh FC)

Capacity: 2,500 (100 Seats)

Year Ground Opened: 1922 (Wallingford Town FC)

Shirt Sponsors: Wallingford Glass Glazing, Namos Solutions Ltd

Kit Manufacturer: Macron

First Team Colours: Orange & Black Shirts, Black Shorts, Orange & Black Socks Second Team Colours: Red & White Shirts, White Shorts, Red & White Socks Programme:  $\pounds 2$ 



# Driving to the Ground



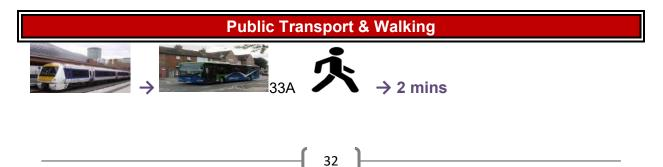
From North South and East take the M40 and take the third exit from North, South and East onto the B4009 and take the sign for RAF Benson and at the end of the road in Wallington take a right to keep on the B4009 and follow the road left and in Benson at the library take the road left (if you pass the three horses you will have to back track) into Church Road.

At the junction take a left onto the B4074 then at the little Gables roundabout take the third exit then take the second exit at the next roundabout then straight on at the next two roundabouts the first exit at the Hithercroft Road roundabout (signposted Hithercroft Industrial Estate) with the ground 200 yards on left.





From the West take the A417 then take a left for Stewarton then at the T Junction turn left onto the A4130 and at the first roundabout take the third exit to keep on the A4130 then go straight on at the next two roundabouts passing Didcot Parkway Station and at the next roundabout take the first exit then third exit at the next roundabout and straight at the next roundabout pass the Golf Club (On the Left) and continue to the High Street Roundabout where you take the third exit for Reading taking Ring Road go along Calvin Thomas Way and third exit roundabout (Sports club on the left) onto Hithercroft Road with the ground on left 200 yards on left.



Train to **Didcot Parkway Railway Station** and then from Stop R3 at the Station take the **Thames Travel 33A bus** to Moose Winter Way on Hithercroft Avenue and it's a one-minute walk back to the ground

Admission

Adults £8.00 Concessions £6.00 Under 16 Free

# Windsor & Eton

Ground: Stag Meadow Street Leonards Road Windsor SL4 3DR Telephone: (01753) 860656 Nickname: The royalists Founded: 2023 Capacity: 4,500 (450 Seats) Year Ground Opened: 1911 (Windsor & Eton FC (1892)) Shirt Sponsors: Thames Kit Manufacturer: Nike First Team Colours: Red Shirts, Black Shorts, Red Socks Second Team Colours: All Blue Shirts, Shorts, Socks Programme: £2

### **Driving to the Ground**



Exit M4 at Junction 6 follow signs for Windsor and then take the third exit from the east and first exit from the west at the roundabout now on Royal Windsor Way relief road (A355/A322) then continue down this road over the River Thames and the flyover, until reaching a very large roundabout then take the third exit into Imperial Road (signposted M3, Ascot and Legoland) until reaching T Junction with traffic lights then turn left at lights into St Leonards Road and after approx. a quarter of a mile take a right where the PREMIER (bright YELLOW signage) shop is the ground entrance/car park is 200 metres on St. Leonards Road





Trains run directly to **Windsor and Eton Central Railway Station** change at Slough for the Branch-Line. Then come out the main entrance and turn left on to Dachet Road and at the Bel and Dragon turn right into Thames Road and walk up to the Theatre Royal and across take the **Thames Line 702 Green Line bus** to Stag Meadow walk back the entrance of the ground is on the left take the road on the left past the cemetery up the lane to the ground.

### Admission

Adults £8.00 Concessions £6.00 Under 16 Free

# Wokingham Town

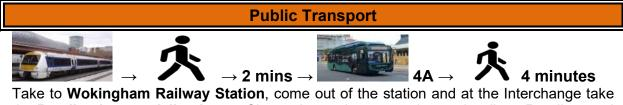
Ground – Emmbrook & Social Sports Club, Lowther Road, Wokingham RG41 1HY Telephone: 01189 780209 Founded: 1875 (Merged with Emmbrook in 2004) Capacity: 2,000 (150 Seated) Team Nickname: The Satsumas Year Ground Opened: 2004 Shirt Sponsors: Blue Print Kit Manufacturer: Macron First Team Colours: Orange & Black Shirts, Black Shorts, Black Socks Second Team Colours: Navy Blue & Sky-Blue Quarters Shirts, Blue Shorts, Blue Socks Programme: £2



### **Driving Directions**



Take the M3 to Junction 10 and take the A329 dual carriageway, then take the exit for Woodley, at the roundabout take the third exit, then keep in the left hand lane for the A3290, then take the left hand lane for the showcase roundabout, there take the first left for the Reading Road, go through two roundabouts, then take a left for Old Forest Road just before the Wokingham sign then first right in Lowther Road and the ground is on the right through the gates is a small parking area.



the **Reading buses 4A lion bus** to Simons Lane, then cross the road walk up Reading road and then take a left into Old Forest Road and you will see the ground on your right then takea right and then walk through the gates to the ground across the cricket ground.

Admission

Adults £8.00 Concessions £6.00 Under 16 Free



### **Premier Division South**

This is a Level 9 Division on the Pyramid or Step 5 on the National League System leading to the Southern League Central Division or Division One South

## **Abbey Rangers**

Ground – Addlestone Moor Ground, Addlestone Moor, Aldderstone KT15 2QH Telephone: 01932 422962 Founded: 1976 Capacity: 1,500 (100 Seated) Team Nickname: Rangers Year Ground Opened: 1976 Shirt Sponsors: Go Green, Spray T Kit Manufacturer: Joma First Team Colours: Black & White Shirts, Black Shorts, Black Socks Second Team Colours: All Yellow Shirts, Shorts, Socks Programme: £2



#### Driving to the Ground

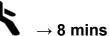


Take the M25 to junction 11 from the south take the third exit and from the North the first exit onto the A317 and at the next roundabout take the third exit onto Alderstone Moor and the ground is 100 yards in front



#### **Public Transport & Walking**





Take the train to **Addlestone Railway Station** then come out of the main entrance and turn left walk to the top of Station Road and then at the second roundabout cross the road take a left into Woodburn Road and follow the path and the entrance to the ground is on the right just past the Woodburn Arms.

#### Admission

Adults £8.00 Concessions £6.00 Under 16 Free

### Alton

Ground - Alton (Bass) Sports Ground, Anstey Road, Alton GU34 2RL Telephone: None Nickname: The Brewers Founded: 1947 (Alton Town FC) Capacity: 2,000 (200 Seated) Year Ground Opened: 2015 Shirt Sponsors: Coomers, Exclusive Network Kit Manufacturer: VX3 First Team Colours: White Shirts, Black Shorts, Black Socks Second Team Colours: Claret & Blue Shirts, Blue Shorts, Blue Socks

#### Programme: £2



#### Driving to the Ground



Take the A31 to Alton and at the roundabout from the north take the second exit and from the south take the first exit onto London Road and follow it left and just down the road in Finchart Nursery on the left there take a right and drive up the lane to the ground which is on the left.



#### **Public Transport & Walking**





Train to **Alton Railway Station** then walk up the Station Lane till you gets to the Railway Inn turn left and walk up Anstey Road and ground is on the right after about 600 yards.

#### Admission

```
38
```

Adults £8.00 Concessions £6.00 Under 16 Free

### **Badshot Lea**

Ground – Wey Court, Farncombe, Godalming, GU7 3JE Telephone - 01483 417520 Founded: 1907 Capacity: 1,976 (200 Seated) Team Nickname: The Baggies Year Ground Opened: 2007 Shirt Sponsors: Brackenwood, Colourstream Kit Manufacturer: Macron First Team Colours: Crimson & Sky-Blue Shirts, Crimson Shorts, Crimson Socks Second Team Colours: Yellow & Green Shirts, Green Shorts, Yellow & Green Socks Programme: £3



#### **Driving to the Ground**



Take the M25 to Junction 10 and take the third exit at the roundabout and from the south it's the first exit onto the A3 and continue onto the Guilford By-pass and leave the by-pass onto the B3000 and then at the roundabout take the second exit and at the next roundabout take the second exit onto the A3100 pass the Three Lions pub on the left and then turn left into Wey Court immediately after the Leathern Bottle pub. Parking: Please note that the club car park is for players and officials only. Spectators are asked to use the public car park next door to the ground.

#### **Public Transport**



 $\rightarrow$  8 mins

39

Turn left at **Farncombe Railway Station** walk down the road and take a left into Summer Road then first right into St Johns Road then first left into Fern Road then first right into Kings Road and the end turn right then first left after the Leather Bottle pub the ground is on the right.

The alternative is to cross the station bridge take a left at the end walk down to the cricket ground and then right across the cricket ground then across the part of the Golf course the ground is on the right.

Admission

Adults £8.00 Concessions £6.00 Under 16 Free

## Balham

Ground – Imperial Fields, Bishopford Road, Morden SM4 6BF Telephone – 0208 6483248 Founded: 2011 Ground Capacity: 4,000 (610 Seated) Team Nickname: The Hammers Year Ground Opened: 2002 (Tooting & Mitcham FC0 Shirt Sponsors: Keeting Estates Kit Manufacturer: Farrellys First Team Colours: Red Shirts, Black Shorts, Red Socks Second Team Colours: All White Shirts, Shorts, Socks Programme: £2



FS





From the M25 exit at Junction 8 at Reigate Hill and coming anti clockwise take the third exit and from anti clockwise take the first exit at the roundabout and then follow the sign posts then take the A217 and follow dual carriageway all the way, going straight on at every exit until you reach the Rosehill roundabout there take the third exit which is Bishopford Road. Go do the road and a Texaco garage is situated opposite the main entrance to the stadium.



with Imperial Fields a 5 mins walk you turn left on the road bridge station exit and keep walking up Bishopford Road the ground is on the left.



#### **Admission**

Adults £8.00 Concessions £6.00 Under 16 Free

### **Camberley Town**

Ground – Krooner Park, Krooner Road, Camberley, GU15 2QW Telephone - 01276 65392 Founded: 1894 Capacity: 2,000 (190 Seated) Team Nickname: The Krooners Year Ground Opened: 1923 Shirt Sponsors: Knight TKP Kit Manufacturer: Surridge First Team Colours: Red & White Shirts, Red Shorts, Red Socks Second Team Colours: All Navy-Blue Shirts, Shorts, Socks Programme: £2

#### Driving to the Ground



Take the M25 to Junction 13 and then take the fourth exit and then leave the M25 at junction 12 and take the first exit onto the A3 and leave the A3 for Frimley and Farnborough and at the roundabout take the second exit and they take the first exit for Frimley and then at the roundabout take the first exit and go straight on at the next and continue till Eden Vauxhall and then take the third left into Kronner Road and the ground is in front of you after 50 yards.





Train to **Camberley Railway Station** then walk out of the main entrance and walk up to Pembroke then take the **Stagecoach South 1 Gold bus** from Stop D to the Royal Standard pub then walk across the road down Krooner Road the ground is at the end.



#### Admission

#### £6 for Adults,

£3 for concessions

£2 for children or free if they come in with an Adult

## Chipstead

Ground - The High Road Chipstead CR5 3SF Telephone: 01737-553250 Team Nickname: The chips Founded: 1906 Capacity: 2,000 (250 Seated) Year Ground Opened: 1906 Shirt Sponsors: Hugh Antony Interiors Limited, Kenny's Kit Manufacturer: Kappa First Team Colours: Green & White Shirts, Green Shorts, White Socks Second Team Colours: All Pink Shirts, Shorts, Socks Programme: £3

#### Driving to the Ground



From junction 7 on the M25 heading north on the M23 which soon becomes the A23 or south from Croydon on the A23 and then follow the A23 towards Coulsdon and take the Coulsdon bypass signposted M23 and Gatwick.



At the second set of lights after leaving the bypass turn right into Star Lane (there is a BP garage on the corner) and follow Star Lane into Elmore Road, keeping the church and the green on your left until reaching the crossroads with High Road. Turn left (Signposted Lower Kingswood & Reigate) and parking is 200 yards on your left. To walk to the ground leave via

43

the car park entrance turn left and the clubhouse and turnstiles are a further 200 yards along the main road.



Train to **Merstham Railway Station** and take a taxi to the ground the hill is too dangerous to walk



Admission

Adults £8.00 Concessions £6.00 Under 16 Free

### Cobham

Ground - Leg of Mutton Field, Anvil Lane, Downside Bridge Road, Cobham, KT11 3EP Telephone - 07757 980497 Founded: 1890 Capacity: 2,000 (200 Seated) Team Nickname: The Hammers Year Ground Opened: 1890 Shirt Sponsors: McDonald Fencing Kit Manufacturer: Puma First Team Colours: Red & Black Shirts, Black Shorts & Socks Second Team Colours: All Yellow Shirts, Shorts, Socks Programme: £2

**Driving to the Ground** 



Leave M25 at junction 10 and from the east take the first exit and from the west take the third exit onto Portsmouth Road then take the first exit and at the roundabout take the third exit onto the A245 go straight on at the first roundabout and at the second take the second exit into Between Streets and then at Waitrose turn right down Downside Bridge Road then just past the car park take a right up the lane to the ground.





Take the train to **Weybridge Railway Station** and then walk up to Stop D and take the **Falcon Busses 436 bus** to Barnes Wallis Drive cross the road and take the **Chatterbus C2 bus** to Between Streets/Litchfield Gardens then walk back cross the road walk take a left and follow the road to the ground.





Adults £8.00 Concessions £6.00 Under 16 Free



Ground - King George's Field Queen Mary Close Hook Rise South Tolworth KT6 7NA Telephone - 020 8397 3368 Team Nickname: The Amateurs or Chocolate & Pink Founded: 1939 (Corinthian (1882) London Casuals (1883) merged with Tolworth FC in 1988) Capacity: 2,700 (250 Seated Year Ground Opened: 1946 (Tolworth FC) Shirt Sponsors: Skip It Kit Manufacturer: SK Kits First Team Colours: Chocolate & Pink Shirts, Chocolate Shorts, Chocolate Socks Second Team Colours: All White Shirts, Shorts, Socks Programme: £3



#### **Driving to the Ground**



Take the M25 to Junction 10 and follow the A3 for A307 Kingston and Esher and continue onto the A3 and follow it onto the Kingston By-Pass then come of the By-Pass for the signs for Kingston and A240 then at the roundabout take the fifth exit onto the A3 ramp Signposted A309/ M25, Esher and Hinchley Wood and after 200 yards take a left into Hook Rise South and continue down for 400 yards and take a left into St Mary's Close and park your car there as there is a height restriction of 7 foot under the railway bridge which leads to the ground and walk under the bridge and the ground is on the right.

#### Public Transport



Train to **Tolworth Railway Station**. Turn left out of the station and walk up to the roundabout where you should turn left again, past where the Toby Jug pub used to be, then walk alongside the slip road into Hook Rise South and continue down the road until you reach Queen Mary's Close, where you will see a small sign for the club then walk under the bridge and the ground is on the right.

Admission

Adults £8.00 Concessions £6.00 Under 16 Free

# Epsom & Ewell

Ground - Leg of Mutton Field, Anvil Lane, Downside Bridge Road, Cobham, KT11 3EP Telephone - 0208 397 3368 Founded – 1918 (Epsom Cricket Club FC) Capacity: 2,000 (200 Seated) Team Nickname: The Salts Year Ground Opened: 1890 (Cobham FC) Shirt Sponsors: Kit Manufacturer: First Team Colours: Blue & white Shirts, Blue Shorts, Blue Socks Second Team Colours: All Yellow Shirts, Shorts, Socks Programme: £2



#### Driving to the Ground



Leave M25 at junction 10 and from the east take the first exit and from the west take the third exit onto Portsmouth Road then take the first exit and at the roundabout take the third exit onto the A245 go straight on at the first roundabout and at the second take the second exit into Between Streets and then at Waitrose turn right down Downside Bridge Road then just past the car park take a right up the lane to the ground.



Take the train to **Weybridge Railway Station** and then walk up to Stop D and take the **Falcon Busses 436 bus** to Barnes Wallis Drive cross the road and take the **Chatterbus C2 bus** to Between Streets/Litchfield Gardens then walk back cross the road walk take a left and follow the road to the ground.



Admission

Adults £8.00 Concessions £6.00 Under 16 Free

### **Eversley &** California

**Ground** - Fox Lane Park, Bob Schofield Way Eversley RG27 0NS **Telephone**: 01189 732400 **Founded** – 1910 (Merger of Eversley FC (1910) and California Youth FC (1975) in 2012) Capacity: 1,032 (Seated 100) Team Nickname: The Boars Year Ground Opened: 1975 (California Youth FC) Shirt Sponsors: Foxes Kit Manufacturer: VX3 First Team Colours: Yellow Shirts, Blue Shorts, Blue Socks Second Team Colours: All White Shirts, Shorts, Socks Programme: £2



#### **Driving to the Ground**



Take the M25 to Junction 4 and then merge onto the M3 then take junction 4A for Farnborough and at the roundabout take the first exit and at the next roundabout take the third exit and go straight on at the next one and take a left into Handford Road at the Cricketers Signpost and continue to the next main roundabout there take the first exit onto Reading Road then take the fifth right into Fox Lane and follow it right into the Cemtex sight then then take first left into Bob Schofield Way and the ground is at the end of it with a small amount of parking.





and take the **Stagecoach South 3 bus** to Robins Grove Crescent in Yateley from there it's a mile walk you take the first left cross the road and take the first right into Castor Court and walk to the end there take a left onto Eversley Road then take the third right into Fox Lane and follow the road right after the farm then take first left into Bob Schofield Way and the ground is at the end of it.

#### **Admission**

Adults £8.00 Concessions £6.00 Under 16 Free

### **Fleet Town**

Ground – Calthorpe Park Ground, Crookham Road, Fleet GU51 5FA Telephone: None Founded – 1890 Capacity: 2,000 (250 Seated) Team Nickname: The Blues Year Ground Opened: 1923 Shirt Sponsors: Dominos Pizza Kit Manufacturer: Macron First Team Colours: Navy Blue and Sky-Blue Shirts, Blue Shorts, Blue Socks Second Team Colours: All Yellow Shirts, Shorts, Socks Programme: £2



#### Driving to the Ground



Take the M4 to Junction 4A and from the east take the first exit at the roundabout at the next take the first exit, from the west at the roundabout take the second exit onto the A3013, at the exit roundabout take the third exit onto Cove Road, at the next roundabout take the first exit, at the next roundabout take the first exit int Minley Road, just past Fleet Railway Station take a right onto fleet Road and follow it left, at the next roundabout take the first exit onto the A323, at the lights go straight on and at the Oatsheaf Arms take a right in to Crookham Road for Calthorpe Park the entrance is on the right.



Public Transport

Image: problem of the system
Image: problem of the system
Image: problem of the system

Image: problem of the system
Image: problem of the system
Image: problem of the system

Image: problem of the system
Image: problem of the system
Image: problem of the system
Image: problem of the system

Image: problem of the system
Image: problem of the system
Image: problem of the system
Image: problem of the system
Image: problem of the system
Image: problem of the system
Image: problem of the system
Image: problem of the system
Image: problem of the system
Image: problem of the system
Image: problem of the system
Image: problem of the system
Image: problem of the system
Image: problem of the system
Image: problem of the system
Image: problem of the system
Image: problem of the system
Image: problem of the system
Image: problem of the system
Image: problem of the system
Image: problem of the system
Image: problem of the system
Image: problem of the system
Image: problem of the system
Image: problem of the system
Image: problem of the system
Image: problem of the system
Image: problem of the system
Image: problem of the system
Image: problem of the system
Image: problem of the system
Image: problem of the system
Image: problem of the system
Im

Train to **Fleet Railway Station** then take the **Stagecoach East 7 bus** to Campbell Close outside the Oatsheaf Arms, cross the road and walk down Crookham Road and the ground is on the right.

Admission

Adults £8.00 Concessions £6.00 Under 16 Free



Ground - Spectrum Football Ground, Parkway, Guildford, GU1 1UP Telephone - 01483 443322 or 07757 730304 Founded: 1996 (AFC Guilford) Capacity: 1,500 (255 Seated) Team Nickname: The Sweeney or City Year Ground Opened: 1996 Shirt Sponsors: Agricum Kit Manufacturer: Joma First Team Colours: Red & White Shirts, Red Shorts, Red Socks Second Team Colours: All Yellow Shirts, Shorts, Socks Programme: £2

#### **Driving to the Ground**



Take the A3 (from the North) then exit at the Leisure Centre, turn left at traffic lights after exit, and then immediately left into Parkway, past the Premier Inn Hotel. The Spectrum (Leisure Centre) is on brow of hill on the left at the next lights.

Take the A3 (from the South) and exit at A25/A322 junction then take the second exit at the roundabout (A25) and follow the dual carriageway through three sets of traffic lights, past the Premier Inn Hotel. Spectrum (Leisure Centre) is on brow of hill on left at the next lights.









 $\rightarrow$  3 mins



 $\rightarrow$  5 mins

Take the train to **Guilford Railway Station** then Stop A and take **Compass Travel 18 Bus** to Elgin Gardens then walk up to the roundabout and take a left and cross the road and the ground is on the right after 5 minutes.



The alternative is to take the train to **London Road Railway Station Guilford** turn left and walk up Parkway and when you come to Stoke Park walk across the park to the arena it's an 18 minutes' walk.

52



Admission

Adults £8.00 Concessions £6.00 Under 16 Free

## Horley Town

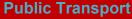
Ground: The New Defence, Anderson Way, off Court Lodge Road, Horley, RH6 8SP Telephone: 01293 822000 Founded: 1896 Capacity: 1,100 (100 Seated) Team Nickname: Clarets Year Ground Opened: 2003 Shirt Sponsors: DR Carpentry, Egochasers Sevens Kit Manufacturer: Macron First Team Colours: Crimson & Sky-Blue Shirts, Crimson Shorts, Crimson Socks Second Team Colours: Blue Shirts, Blue Shorts, Sky-Blue Socks Programme: £2



#### Driving to the Ground



Take the M25 to Junction 3 and from the west take the first exit and from the east take the third exit onto the A217 and follow the road past Reigate College onto the A25, then use the right lanes and take a right into Church Road, at the gunmakers take a left into Bancroft Road, at the lights turn left, then go straight on at the roundabout, at the black Horse Pub take a left into Mill Lane, at the bus stop take a right for the Leisure Centre and then take a right at the Leisure Centre and follow the road to the ground.





Train to **Redhill Railway Station** then walk over to Stop 3 and take the **Metrobus 100 Fastway bus** to Horley Leisure Centre cross the road and walk back take a left and follow the road to the ground.



Admission

Adults £8.00 Concessions £6.00 Under 16 Free

## Knaphill

Ground - Brookwood Country Park Ground, Strathcona Road, Knaphill, GU21 2AY Telephone - 01483 475150 Founded: 1924 (Hillside FC) Capacity: 1,000 (100 Seated) Team Nickname: The Knappers Year Ground Opened: 2004 Shirt Sponsors: Selfords Kit Manufacturer: In House First Team Colours: Red & White Half's Shirts, White Shorts, Red Socks Second Team Colours: Lime Green Shirts, Shorts & Socks Programme: £2



#### **Driving to the Ground**



Take the M25 to junction 10 at the roundabout from the east take the third exit and from the west take the first exit onto the A3 then after 300 yards take the exit for Burpham A3100 and go straight on at the first roundabout and at Sainsbury roundabout take the second exit onto Clay Road and at the end take a right and go the roundabout and do a full U turn onto (Third Exit) Woking Road and then first left onto Bundershot Road and take the third left after crossing the railway bridge into Small Heath Road

At the end take a left and then first right into Blackhorse Road and continue till you cross the railway bridge then take the first right into Heritage Way and at the roundabout take the first exit and then first left and first right it will take you to the ground.







Train to **Camberley Railway Station** then walk over to stop C and take the **Stagecoach East 34 Bus** and get off at Hermitage Woods on Lower Guilford Road from there walk down to the roundabout then take first right cross the road and take the lane to the ground

#### Admission

Adults £8.00 Concessions £6.00 Under 16 Free

## Redhill

Ground - Kiln Brow Three Arch Road Redhill RH1 5AE Telephone: 01737 762129 Nickname: The Lobsters Founded: 1894 Ground Capacity – 2000 (200 Seated) Year Ground Opened: 1984 Shirt Sponsors: Compass Kit Manufacturer: Macron First Team Colours: Red & White Shirts, Red Shorts, Red Socks Second Team Colours: All Yellow Shirts, Shorts, Socks Programme: £2

#### **Driving to the Ground**



Take the M25 to Junction 8 and coming anti clockwise take the third exit and from anti clockwise take the first exit at the roundabout and then follow the sign posts to Reigate on the A217 / Reigate Hill. At the bottom of the hill, go over the level crossing and follow the road around to the left to join the A25. Keep in the middle lane and at the traffic lights by Reigate College follow the road round to the right and then left on the A217 again (Bancroft Road).



At the traffic lights opposite Morrisons turn left on to Bell Street, which becomes Cockshot Hill. Follow the road over the hill, past Canons to the traffic lights in Woodhatch where you turn left

onto the A2044 / Woodhatch Road. AT the mini-roundabout turn right to stay on the A2044. This is a straight road and at the first bend turn left onto Maple Road. At the junction with the A25 turn left and then immediately right onto Three Arch Road. The ground is on your left and the entrance to the free car park is the first turning on the left before the railway bridge.

#### **Public Transport**





100, 400, 420 or 430



Train to **Redhill Railway Station** and take the **Metrobus 100, 400, 420 and 430 buses**. All of these bus routes stop at Kiln Brow and the ground just a few yards from the entrance to Kiln Brow on the right.

Admission

Adults £8.00 Concessions £6.00 Under 16 Free

### Sheerwater

Ground – Eastwood Leisure Centre Albert Drive Sheerwater, Woking GU21 5RF

Telephone - 07791 612008 Founded – 1958 Capacity: 1,000 (400 Seated) Team Nickname: The Sheer Year Ground Opened: Shirt Sponsors: Jewson, Sandown Autopoint Kit Manufacturer: in House First Team Colours: All Blue Shirts, Shorts, Socks Second Team Colours: All Red Shirts, Shorts, Socks Programme: £2

**Driving to the Ground** 

#### North

Exit M25 Junction 11 take the third exit at the roundabout and at the next roundabout take the first exit onto Guilford Road and at Paragoen Roundabout take the first exit into Martyrs Lane and at the end turn left into Woodham Lane and at the mini roundabout take a right and at the lights turn right into Albert Drive and at the next roundabout take a third exit and the ground is at the back of the school so walk down the path to the ground.



Exit M25 Junction 10 and follow A3 towards Guildford. Leave at next junction onto A245 and at the first exit at the roundabout then go on at the next roundabout, straight on at the next roundabout and at the mini roundabout take the second exit onto Sheerwater Road and at the lights having crossed the railway bridge take a left into Albert Drive and at the next roundabout take a third exit and the ground is at the back of the school so walk down the path to the ground.



**Public Transport** 







Train to **West Byfleet Railway Station** walk over to Stop 5 and take the **Stagecoach East 436 bus** to the front of the school just walk down the path to the ground.

436

#### Admission

Adults £8.00 Concessions £6.00 Under 16 Free

## Sutton Common Rovers

Ground - War Memorial Sports Ground; Colston Avenue, Carshalton SM5 2PW Telephone: 0208 642 8658 Founded – 1978 (Inrad FC) Capacity: 5,000 (300 Seated) Team Nickname: The Commoners Year Ground Opened: 1902 (Carshalton St Andrews FC) Shirt Sponsors: More than Lofts Kit Manufacturer: In House First Team Colours: Red Shirts, White Shorts, Red Socks Second Team Colours: All Yellow Shirts, Shorts, Socks Programme: £3

#### Driving to the Ground

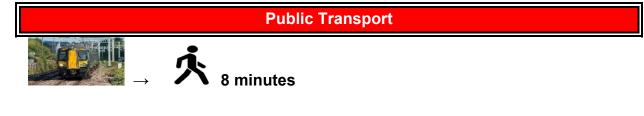


Take the M25 to Junction 10 take the A3 exit to London (S W)/ Guildford/ Kingston then take the first exit at the roundabout for Kingston/ Esher then merge onto Portsmouth Rd/A3, follow the signs for the A3 on the Kingston By Pass then at the roundabout take the fourth exit into Kingston Road, then go straight through at the next roundabout and then take a left into Cheam Road after about 800 yards at the lights. Continue on the road for about 3 ½ mile till you come to AK cars and St Barns Church there turn left up the hill then at the T Junction turn right onto Westmead Road then at the Mini roundabout at May Tree Pub take the first exit the entrance to the ground is down a small alley about 150 yards on your right





Take the M25 to Junction 7 (Signposted Croydon) and follow the A23 past the old Croydon Airport before taking a left after a few miles onto the A232. Follow this road for a couple of miles, passing Beddington Park on your right before you enter Carshalton. Pass through the High Street, passing the two large ponds on your right and then take the next right into West Street. Pass the Racecourse and Hope pubs and then immediately after you pass under the railway bridge take a left into Colston Avenue. The entrance to the ground is down a small alley about 150 yards on your right. This is a busy and narrow road so I would avoid parking down here – there is a car park at the ground ( $\pounds$ 2) or park on West Street.



Train to **Carshalton Railway Station** and take a right onto to West Street and then first left into Colston Avenue and the ground is on the right up a small alley between the houses



Admission

Adults £8.00 Concessions £6.00 Under 16 Free

### **Tadley Calleva**

Ground - Barlows Park Silchester Road Tadley RG26 3PX Telephone: 07787 501028(M) Founded - 1989 Capacity: 1,500 (150 Seated) Team Nickname: The Taders Year Ground Opened: 2007 Shirt Sponsors: A4 Metal Recycling Kit Manufacturer: Kappa First Team Colours: Yellow Shirts, Yellow Shorts, Black Socks Second Team Colours: Dark Blue & Sky-Blue Half's Shirts, Blue Shorts, Blue Socks Programme: £2



#### **Driving to the Ground**



From the East take the third exit or first exit at Junction 11 M4 onto Basingstoke Road and at the lights take a right into Mearoak Lane and take the first exit at the next roundabout and then first right Grazeloy Green Road continue straight through four roundabouts and at the Shell garage at the lights on the Reading Road follow it left and at the lights beside the Lloyds Bank take a left into Silchester Road and just after the crossroads there is a sign on the left for the ground where there plenty of parking.





Train to **Basingstoke Railway Station** then walk out the main entrance and from Stop Y take the **Stagecoach South 2 Bus** to the corner of Silchester Road on Mulfords Hill cross the road and take a right into Silchester Road the ground is a few yards past the crossroads on the left across from the Broomssquire pub.

Admission

Adults £8.00 Concessions £6.00 Under 16 Free

## Thatcham Town

**Ground**: Waterside Park, Crookham Road, Thatcham, RG19 4PA **Telephone**: 01635 862016

Team Nickname: The Kingfishers **Founded:** 1894 Capacity: 2,000 (140 Seated) Year Ground Opened: 1992 Shirt Sponsors: Mettal Kit Manufacturer: Macron First Team Colours: Blue & White Shirts, White Shorts, Blue & White Socks Second Team Colours: All Grey Shirts, Shorts, Socks Programme: £3



Driving to the Ground



From the M4 junction 13 take the signs for Newbury keep on the right fork onto the A34 and keep to the left and take the signs for the A339 and go through one roundabout then at the lights take the left lane onto London road which Take you onto the A4 and follow it to Thatcham and at the Sony roundabout turn into Pipers Lane. At next roundabout turn left, crossing over the railway line with the entrance to Waterside Park 300 yards on left hand side.

**Public Transport** 

S FIL



5 minutes Train to **Thatcham Railway Station** five minutes' walk to the ground turn left out of the railway station cross two River Bridges then take a slight right into Waterside Road the ground is first left on the road.

Admission

Adults £8.00 Concessions £6.00 Under 16 Free

62

## Tooting & Mitcham United

Ground – Imperial Fields, Bishopford Road, Morden SM4 6BF Telephone – 0208 6483248 Nickname(s): The Terrors Founded: 1932 (Merger of Tooting FC and Mitcham Wanderers FC) Ground Capacity: 4,000 (610 Seated) Year Ground Opened: 2002 Shirt Sponsors: Tooting Kit Manufacturer: SK Kits First Team Colours: Black & White Shirts, Black Shorts, Black Socks Second Team Colours: All Purple Shirts, Shorts, Socks Programme: £2



FS

#### Driving to the Ground



From the M25 exit at Junction 8 at Reigate Hill and coming anti clockwise take the third exit and from anti clockwise take the first exit at the roundabout and then follow the sign posts then take the A217 and follow dual carriageway all the way, going straight on at every exit until you reach the Rosehill roundabout there take the third exit which is Bishopford Road. Go do the road and a Texaco garage is situated opposite the main entrance to the stadium.

63



#### **Public Transport & Walking**







 $\rightarrow$  5 mins

Train to **Wimbledon Railway Station** then walk over to the Tram link to **Mitcham Station** with Imperial Fields a 5 mins walk you turn left on the road bridge station exit and keep walking up Bishopford Road the ground is on the left.

Admission

Adults £8.00 Concessions £6.00 Under 16 Free

## **Division 1**

Level 6 FA National League System or Level 10 of the Pyramid with Promotion to Combined Counties Premier Division

### **Bedfont**

Ground - The Orchard, Hatton Road, Bedfont, TW14 9QT Telephone: 020 8890 7264 Founded – 2012 (Merger of Bedfont and Feltham FC) Capacity: 1,032 (Seated 100) Team Nickname: The Yellows Year Ground Opened: 2012 Shirt Sponsors: Morningside Scaffolding Kit Manufacturer: In House **First Team Colours:** Yellow Shirts, Blue Shorts, Blue Socks **Second Team Colours:** All Blue Shirts, Shorts, Socks **Programme:** £2

**Driving to the Ground** 



Take the M25 to Junction 4 and take the first exit at the roundabout and from the south it's the third exit onto the A3113 and at the next roundabout take the second exit and go straight on at the next roundabout onto the southern Perimeter Road and at Heathrow Airport roundabout take the third exit onto Beacon Road and second exit onto Stanwell Road and go straight on at the crossroads and then take the first right into Hatton Road and the ground is across from the Duke of Wellington Pub with parking





Train to **Feltham Railway Station** then take the **London Transport H25 bus** and get off at Myrtle Avenue and it's a one-minute walk to the ground.





Take the Piccadilly line to **Hatton Cross Underground Station** walk out the main entrance at the crossroads cross the road and then walk and take the first right into Hatton Road the ground is on the right about 9 minutes' walk just past the Social Club walk through the gates and up the lane to the ground.

Admission

Adults £9 OAP's/Students £7 Under 16's £3 Under 11 Free



Ground – Ascot Racecourse, Car Park 10, Winkfield Road, Ascot SL5 7LJ Telephone - 07798 701995 Founded – 2009 Capacity: 1,500 (100 Seats) Team Nickname: County Year Ground Opened: 1990 (Ascot United FC) Shirt Sponsors: Diversified Kit Manufacturer: Nike First Team Colours: White Shirts, Green Shorts, Green Socks Second Team Colours: All Red Shirts, Shorts, Socks Programme: £2



Main Stand

#### **Driving to the Ground**



From the North take the M40/A40 to Holyport roundabout then take the first exit onto the A308 then take the fourth exit at the next roundabout onto the A330 then at Holyport Lodge takea sharp left then at the junction go straight on into Holyport Road then right into Moneyrow Greens and continue to Finfield then take a right at the crossroads for Ascot, then first left into Drift Road and at the end take a left for Windsor and at the roundabout take the second exit, third exit at the next roundabout onto the A332 then go on straight on at the next two roundabout and at the Heatherwood Hospital roundabout take the first exit onto Ascot High Street and at the first mini-roundabout go straight. At mini roundabout at end of High Street turn left along A330 Winkfield Road and then go under bridge and take first right signposted Car Park 7 & 8and then continue forwards past golf club, through gates and follow the track to the end.





From the South take the M3 to junction 3 then take the first exit at the roundabout on the A332 then keep to the right filter and take the road up the Kings Ride to Heatherwood Hospital roundabout take the first exit onto Ascot High Street and at the first mini-roundabout go straight. At mini roundabout at end of High Street turn left along A330 Winkfield Road and then go under bridge and take first right signposted Car Park 7 & 8and then continue forwards past golf club, through gates and follow the track to the end.

Please arrive from Ascot High Street as some sat navs will direct you by a back road which ends in a locked gate and you will have to retrace your route

#### **Public Transport**





#### $\rightarrow$ 22 mins

Train to **Ascot Railway Station** then walk up Station Hill till you get Bar 1 in front on you then take a right and then left and first right in Course Walk and at the end take a left into Winkfield Road and walk under the railway course and then take the first right for the Golf Course then take the track right and follow it up to the ground.

67

#### Admission

Adults £9 Concessions £7 Under 16 £2 Children under 12 Free

### **Brook House**

Ground - Farm Park Kingshill Avenue Hayes UB4 8DD Main Telephone No 0208 845 0110 Founded: 1974 (Brook House AFC) Capacity: 1,500 (100 Seated) Team Nickname: The Brook Year Ground Opened: 1974 Shirt Sponsors: Aitken Builders Kit Manufacturer: In House First Team Colours: blue & white Shirts, Blue Shorts, Blue Socks Second Team Colours: All White Shirts, Shorts, Socks Programme: £2

#### **Driving to the Ground**



Take the M25 to Junction 16 and join the M40 towards Uxbridge and continue onto the A40 then exit the A40 at the A4180 ramp to Hayes and Yeading and then at the roundabout, take the third exit onto West End Road/A4180 and drive for about a mile to the next roundabout there take the fourth exit into Yeading Lane

Travel down the Lane till the lights at the medical centre and get in the righthand lane and take a right into Kingsmill Avenue and after 400 yards just after the bend take a right just after Kingsmill Close to the ground.



#### **Public Transport**



Take train to **Hayes & Harlington Underground Station**, walk out and then take the **Transport for London Bus 90** to Kingshill Close, walk down past Kingshill Close cross the road and take the lane to the ground on the right.

90



**Admission** 

Adults £9 OAP's/Students £7 Under 16's £3 Under 12 Free

## **Chalfont St Peter**

Ground – Mill Meadow Gravel Hill, Gerrards Cross, SL9 9QX Main Telephone No: - 01753 885 797 Founded: 1926 Capacity: 1,500 (100 Seated) Team Nickname: Saints Year Ground Opened: 1949 Shirt Sponsors: KL Recycling, SK kits Kit Manufacturer: Surridge First Team Colours: Red & Green, Shirts, Red Shorts, Green Socks Second Team Colours: All Blue Shirts, Shorts, Socks Programme: £2

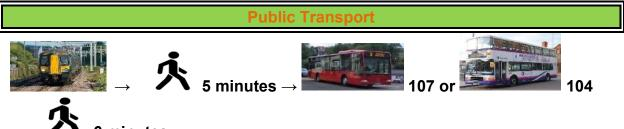


Driving to the Ground



Take the M25 to Junction 16 and then leave the M40 at Junction 1 and follow the A413 (Amersham Road). The ground is adjacent to the Chalfont Community Centre off Gravel Hill which is part of the A413 on the righthand side.





#### $\rightarrow$ **/** 6 minutes

Train to **Gerrards Cross Railway Station** then walk out of the main entrance turn right and walk to the end of the station approach and turn left and take the from Stop B **Carousel 107** 

**bus** or **Stagecoach East 104 bus** to the Wagon & Horses Pub on Gravel Hill, walk back the way the bus came to the ambulance hut take the right left up to the ground.

**Admission** 

Adults £9 OAP's/Students £7 Under 16's £3 Under 12 Free

## Colliers Wood United

Ground – Wibbandune Sports Ground, Robin Hood Way, Wimbledon London SW20 0AA Telephone - 0208 942 8062 (and Fax) Founded: 1874 (Vandyke FC) Capacity: 2,000 (100 Seated) Team Nickname: The Wood Year Ground Opened: 1874 Shirt Sponsors: Snenny Motors Kit Manufacturer: Joma First Team Colours: Blue & Black Shirts, Black Shorts, Blue Socks Second Team Colours: Red & White Shirts, Red Shorts, Red Socks Programme: £2



#### **Driving to the Ground**



Take the M25 to junction 10 and take the first exit at the roundabout then head north on the Portsmouth Road (A3) past the Coombe Lane interchange and the ground is situated 800 yards past this junction on the right near a footbridge. However, you have to drive a further mile or so for the turn off marked A3 South (Portsmouth Road) and come back on yourself by taking the fourth exit at Putney Village roundabout to access the ground by staying in the inside lane and indicate early as the turn in to the ground is pretty sharp. Parking on the ground is limited however, so you may prefer to park on the opposite side of the A3 and use the footbridge.




From the North join the M25 anti clockwise and take it to Junction 10 and take the third exit and follow the directions above from the south.



#### **Public Transport & Walking**





265



 $\rightarrow$  5 mins

Train to **Putney Bridge Railway Station** then come out of the main entrance and to Stop FB and take **London Transport 265 bus** to the ground then walk turn left and follow the path to the ground which is on the left.

Admission

Adults £9 OAP's/Students £7 Under 16's £3 Under 12 Free

# FC Deportivo Galicia

Ground - Bedfont Sports Recreation Ground Hatton Road Bedfont TW14 8JA Telephone: 0208 831 9067 Founded – 1968 Capacity: 3,000 (Seated 200) Team Nickname: Depro Year Ground Opened: 2012 Shirt Sponsors: Estrella Galicia Kit Manufacturer: Hummel First Team Colours: Blue Shirts, Blue Shorts, White Socks Second Team Colours: All Red Shirts, Shorts, Socks Programme: £2



## Driving to the Ground



Take the M25 to Junction 4 and take the first exit at the roundabout and from the south it's the third exit onto the A3113 and at the next roundabout take the second exit and go straight on at the next roundabout onto the southern Perimeter Road and at Heathrow Airport roundabout take the third exit onto Beacon Road and second exit onto Stanwell Road and go straight on at the crossroads and then take the first right into Hatton Road and just before the Duke of Wellington Pub take a right and the ground is in front of you

**Combined Counties Football League** 





Train to **Feltham Railway Station** then take the **London Transport H25 bus** and get off at Myrtle Avenue and it's a one-minute walk to the ground.





Take the Piccadilly line to **Hatton Cross Underground Station** walk out the main entrance at the crossroads cross the road and then walk and take the first right into Hatton Road the ground is on the right about 9 minutes' walk just past the Social Club walk through the gates and up the lane to the ground.

#### **Admission Price**

Adults £9 OAP's/Students £7 Under 16's £3 Under 12 Free

# Hillingdon Borough

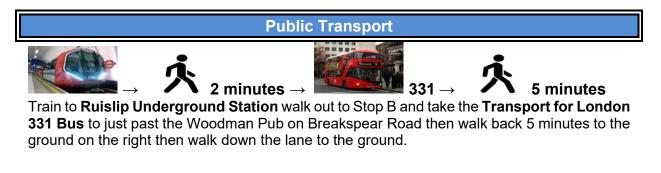
Ground – Middlesex Stadium Breakspear Road Ruislip HA4 7SB Telephone: 01895 639544 Founded – 1872 Capacity: 3,500 (Seated 200) Team Nickname: Borough Year Ground Opened: 1990 Shirt Sponsors: CVS Van Hire Kit Manufacturer: In House First Team Colours: All Blue Shirts, Shorts, Socks Second Team Colours: All White Shirts, Shorts, Socks Programme: £2



#### Driving to the Ground



Take Junction from the South and North and follow the signs and join the M40 and continue onto the A40 then take the junction for the B467 and at the roundabout take the first and go straight on at the next and go straight on at the next and at the Breakspear Arms pub take a right into Breakspear Road and just after the Woodsman pub (on the right) take a left for the Middlesex ground and there is a small car park beside the ground



#### **Admission Price**

Adults £9 OAP's/Students £7 Under 16's £3 Under 12 Free

# Holmer Green

Ground – Airedale Park Holmer Green Sports Watchet Lane, Holmer Green, HP15 6UF Telephone - 01494 711485 Nickname: The Greens Founded: 1908 Capacity: 2,000 (160 Seats) Year Ground Opened: 1975 Shirt Sponsors: Amersham Dec Kit Manufacturer: Joma First Team Colours: Green & white Shirts, Green Shorts, White Socks Second Team Colours: All Orange Shirts, Shorts, Socks Programme: £2



## Driving to the Ground



Take the M40 to Junction 4, take the A404 exit to High Wycombe/Marlow/Maidenhead then take the third exit on A404 Marlow Hill then go straight on at the mini roundabout then at Wycombe Abbey High School Roundabout take the first exit and then at the next mini roundabout take the second exit past the Police Station onto Victoria Road and continue on to Hazelmere and at the mini roundabout with Esso garage in fron take the first exit onto Holmer Green Road then at the next mini roundabout take the second exit the next mini roundabout take the second exit into Sawpit Lane which becomes Watchet Lane the entrance to the ground is on the left after 700 yards park your car at the Sports Centre and walk up the lane to the ground.





Train to **Amersham Underground Station** then walk out to the bus Stop J and take **Carousel 1A Bus** to the Sawpitt Hill then walk back and into Wachet Lane and walk about 10 mins the entrance to the ground is on the left and take a right for the football ground.

## **Admission Price**

Adults £9 OAP's/Students £7 Under 16's £3 Under 12 Free



Ground – Honeycroft Horton Road West Drayton UB7 8HX Telephone No: 01895 443557 Nickname: Ley Founded: 1930 Capacity: 3,370 (250 Seated) Year Ground Opened: 1978 (Uxbridge FC) Shirt Sponsors: Coomers Kit Manufacturer: Nike First Team Colours: Red White & Black Shirts, Blue Shorts, Red Socks Second Team Colours: All Blue Shirts, Shorts, Socks Programme: £2

**Driving to the Ground** 



Take the M4 to Junction 4 (Heathrow), and at the roundabout take the first exit from the west and the third from the East then the A408 towards Uxbridge for 1 mile, and after the railway bridge take the first exit at the roundabout go straight through the next roundabout onto Horton Road and then take the first right up the lane to the ground.





Train to **West Drayton Railway Station** then a short walk then From Stance E take the **London Transport 350 bus** to Horton Close walk back and take a right and follow the road to the ground.



Russ Wycombe Wanderers

#### Admission

Adults £9 OAP's/Students £7 Under 16's £3 Under 12 Free

# London Sumari Rovers

Ground – Rectory Meadows, Park Road, Hounslow Road, Hanworth, TW13 6PN Telephone - 020 8831 9391 Founded: 2017 Capacity: 1,500 (100 Seated) Team Nickname: The Warriors Year Ground Opened: Shirt Sponsors: Takaki Securities Kit Manufacturer: Joma First Team Colours: Red Shirts, Black Shorts, Black Socks Second Team Colours: All Blue Shirts, Shorts, Socks Programme: £2



#### **Driving to the Ground**



Take the M25 to junction 12 from the east and from the West and join the M3 then take the sign for A314 onto Hounslow Road take a left and go straight on at the first roundabout then

take left into Park Road and follow it till the bottom of the road and park your car there and take a left a follow the path to the ground.



Train to **Feltham Railway Station** then walk up the station way then take a right into High Street till you get to Aldi then cross the road and take the **London United H25 bus** to Castle Way walk down and take the first left and the entrance to the ground is on the left after 100 yards





The alternatives are to go to **Hampton Railway Station** and walk across and take the **London United 111 bus** to Bear Road then walk up and cross-Country Road using the bridge and then turn left onto Park Road and follow the path the ground.

#### Admission

Adults £9 OAP's/Students £7 Under 16's £3 Under 12 Free

# Molesey

Ground – Walton Park, 412 Walton Road West, Molesey, KT8 0JG Telephone - 0208 979 4283 Nickname: The Rocks Founded: 1885 Ground Capacity: 2,150 Year Ground Opened: 1953 Shirt Sponsors: Watsons Kit Manufacturer: Adidas First Team Colours: Black & White Shirts, Black Shorts, Black Socks Second Team Colours: Yellow Shirts, Blue Shorts, Yellow Socks Programme: £2



## Driving to the Ground



From North and South take Junction 10 on the M25 and then take the A3 and from the East take the A3 then take the A244 for Esher then take first exit at the roundabout onto the A244 and take it into Esher and at the crossroads beside the Bear Tavern take a right onto the A307 for London and just past Sandown Racecourse take a left into Station Road and continue and after crossing the River Ember and at the roundabout take a left or first exit at the mini roundabout and just before the recreation ground turn left into Mole Lane and the ground is on the left



## Public Transport & Walking





Train to **Hampton Court Railway Station** walk out of the approach take a slight left walk up to the garage showroom there cross the road and walk down Bridge Street at the first roundabout walk straight on and at the next Garage turn right into Arnison Road and at the end turn left into Manor Road walk down to Points Arms then turn right on Walton Road walk up the road there is a sign for the ground there walk up the lane to the ground.

## Admission

Adults £9 OAP's/Students £7 Under 16's £3 Under 12 Free



Ground – Boundary Stadium, Altham Way, off Little Oxhey Lane, South Oxhey, WD19 6FW Telephone: 0208 421 6277 Nickname: The Jets Founded: 1972 Capacity: 2,000 (150 Seated) Year Ground Opened: 1972 Shirt Sponsors: Carlsberg Kit Manufacturer: Nike First Team Colours: All Blue Shirts, Shorts, Socks Second Team Colours: All Red Shirts, Shorts, Socks Programme: £2



## **Driving to the Ground**



Take the M25 to Junction 17 and third exit from the south and first from the North and at the next roundabout take the first exit onto the A412 and continue to the Bury lake roundabout and take the third exit onto Riverside Avenue and then third exit at the Colne River roundabout onto Church Lane and third exit at the next roundabout onto London Road and continue to the Prince of Wales pub and take a left for Bushey and Oxhey.

Continue down the road to the end of Batchworth Lane and then take a right and after having just past NATO Maritime Command building take a left into The Woods and at the Dick Wittington Pub mini roundabout take the second exit then take fourth right into Altham Way and at the top the car park on the right and then follow a path to the ground.



## **Public Transport**



Train to **Carpenders Park Underground Station** walk out on to Prestwick Road then take the fourth left into Ormskirk Road then right on Little Oxley Way then take the second on the right between the new houses and the ground is at the end of the road.

Admission Price

Adults £9 OAP's/Students £7 Under 16's £3 Under 12 Free

# Penn & Tylers Green

Ground - French School Meadows Elm Road Penn HP10 8LF Telephone: 01494 815346 Nickname: The Penn Founded: 1905 Capacity: 2,500 (100 Seats) Year Ground Opened: 1949 Shirt Sponsors: Sysmycro Kit Manufacturer: In House First Team Colours: All Blue Shirts, Shorts, Socks Second Team Colours: All Red Shirts, Shorts, Socks Programme: £2

#### **Driving to the Ground**



**From North and West** - M40 to High Wycombe leave at Junction 4 and then follow A404 to Amersham, via Wycombe. Stay on A404 up the hill past railway station for approx. three miles and at Hazlemere Crossroads turn right onto the B474 signposted to Penn and Beaconsfield. Continue for approx. for about one mile and after the crossroads, coming out of the dip, the ground is on the left.





**From East & South –** Take the M40 then leave at Junction 2 and take the third exit at the roundabout and then the first exit road signposted Beaconsfield. Then at the next roundabout take the first exit and at the Saracen Pub roundabout take the third exit onto the B474 and follow the road through Penn towards Hazlemere, pass the pond on green (left) and Red Lion Pub (right) and entrance to ground is on the right had side.



Take to **Beaconsfield Railway Station** walk over to the Post Office walk across to the bus stop then take the **Carousel 31 bus** from Stop E to The Pond in Penn then walk back take a left into The Elm then take first left up the lane to the ground.



#### Admission

Adults £9 OAP's/Students £7 Under 16's £3 Under 12 Free

# **PFC Victoria**

Ground - Robert Parker Stadium, Short Lane Stanwell TW19 7BH Telephone: 01784 245908 Founded: 2016 Capacity: 500 Team Nickname: Polska Year Ground Opened: 1949 Shirt Sponsors: Parker Pens Kit Manufacturer: In House Home Colours: All Red Shirts, Shorts, Socks Away Colours: All White Shirts, Shorts, Socks **Programme:** £2

## Driving to the Ground



Take M25 to Junction 13 then leave motorway to join A30 towards London then stay on A30 through Crooked Billet Roundabout and go towards Ashford Hospital. Then after passing hospital at a large crossroads, stay on A30 and take the third left hand turn by the blue footbridge over the road into Short Lane. Ground is signposted from main road with the ground is about guarter of a mile on the right-hand side (Signposted) down Short Lane.





 $\rightarrow$  3 mins

Take the Underground to Hatton Cross then walk out and take the London 490 Bus to Sealand Road then walk back to the Southern Perimeter Road cross over then take a left over the bridge into Bedfont Road then take the first left into Long Lane and the ground is on the left after 200 yards.



Train to Heathrow Terminal Four Railway Station then walk up and take the London Bus 490 bus to Sealand Road then walk back to the Southern Perimeter Road cross over then take a left over the bridge into Bedfont Road then take the first left into Long Lane and the ground is on the left after 200 yards.



Admission

Adults £9 OAP's/Students £7 Under 16's £3 Under 12 Free

# Rising Ballers Kensington

Ground – Berkley Fields, Berkeley Avenue, Greenford UB6 0NX Telephone: 020 8422 8923 Founded – 2012 (AFC Hillgate) Capacity: 3,400 (Seated 250) Team Nickname: The Borough Year Ground Opened: 1945 (North Greenford United FC) Shirt Sponsors: Sports Direct Kit Manufacturer: Nike First Team Colours: Shirts, Shorts, Socks Second Team Colours: Shirts, Shorts, Socks Programme: £2

## Driving to the Ground



From the West Take the M40 and take the sign for Greenford and at the roundabout take the first left into Greenford Road and from the east take the sign for Greenford and at the roundabout take the third exit into Greenford Road and cross the canal and take the first right after this into Berkley Avenue and at the bottom is a path on the right for the ground.



## **Public Transport**



# $\rightarrow$ 7 mins

Train to **Greenford Railway Station** turn right out of the station down Oakfield Lane to Railway Pub take a right into Rockware Avenue and then take the first left into Greenford Road then take the second right into Berkley Avenue and at the bottom is a path on the right for the ground.



Admission

Adults £9 OAP's/Students £7 Under 16's £3 Under 12 Free

# **Sandhurst Town**

Ground –Sandhurst Memorial Park, Yorktown Road, Sandhurst, GU47 9BJ Telephone - 01252 878768 Founded – 1910 Capacity: 1,100 (Seated 50) Team Nickname: The Fizzers Year Ground Opened: 1997 Shirt Sponsors: Soccer Supplement Kit Manufacturer: Nike First Team Colours: Red & white Shirts, Black Shorts, Black Socks Second Team Colours: All Black Shirts, Shorts, Socks Programme: £2



# **Driving to the Ground**



Take the M25 to Junction 12 and merge on to the M3 South and leave a junction 4 and take the first exit at the roundabout onto the A331 and take the second exit at the next roundabout and go straight on at the Blackwater roundabout and after just over a mile you will come to light with a Beefeater restaurant in front of you get in the left hand lane and then take a left and just past the Town hall pitches then take a left down the lane to the ground or park at the gardens and walk down the lane to the ground which 100 yards from the main road.

#### **Public Transport**





 $\rightarrow$  10 mins

Turn right out of **Sandhurst Railway Station** and walk down Yorktown Road past four pubs and some nice food at Papa Joes and the ground is on the right-hand side and ground is 10 mins walk from station. **Combined Counties Football League** 



Admission

Adults £9 OAP's/Students £7 Under 16's £3 Under 12 Free

# Sport London e Benfica

Ground - Spratleys Meadow School Lane Amersham HP7 0EJ Telephone – 01494 727428 Founded: 1981 Capacity: 1,500 (200Seated) Team Nickname: The Reds Year Ground Opened: 1920 Shirt Sponsors: Retrofordt Kit Manufacturer: Amax First Team Colours: Red & White Shirts, Red Shorts, White Socks Second Team Colours: All Yellow Shirts, Shorts, Socks Programme: £3

#### Driving to the Ground



Take the M25 to junction 18 and take a right for the north and from the South take a left for the A404 and at the first roundabout go straight on the third exit and the next followed by first exit at the next and straight on at the next roundabout and at the double mini roundabout take the first exit and straight on at the next two roundabouts on Sycamore Road and cross the

railway bridge in to Rectory Hill and at the next roundabout take the second exit into School Lane and the ground is on the left.



#### Public Transport

Train to Amersham Railway Station then turn right out of the main entrance and take first

I rain to **Amersham Railway Station** then turn right out of the main entrance and take first left then at the lights at the bottom of Rectory Hill take a left into School lane and the ground is 300 yards on your left.



#### **Admission Price**

Adults £9 OAP's/Students £7 Under 16's £3 Under 12 Free

# **Spartans Youth**

Ground - The Orchard, Hatton Road, Bedfont, TW14 9QT Telephone: 020 8890 7264 Nickname: Youth Founded: 2016 Capacity: 1,032 (Seated 100) Year Ground Opened: 1920 (Bedfont & Felltham FC) Shirt Sponsors: None Kit Manufacturer: Nike First Team Colours: Lime Green & Black Shirts, Black Shorts, Black Socks Second Team Colours: All Black Shirts, Shorts, Socks Programme: £2

#### **Driving to the Ground**



Take the M25 to Junction 4 and take the first exit at the roundabout and from the south it's the third exit onto the A3113 and at the next roundabout take the second exit and go straight on at the next roundabout onto the southern Perimeter Road and at Heathrow Airport roundabout take the third exit onto Beacon Road and second exit onto Stanwell Road and go straight on at the crossroads and then take the first right into Hatton Road and the ground is across from the Duke of Wellington Pub with parking





Train to **Feltham Railway Station** then take the **London Transport H25 bus** and get off at Myrtle Avenue and it's a 1-minute walk to the ground.





Take the Piccadilly line to **Hatton Cross Underground Station** walk out the main entrance at the crossroads cross the road and then walk and take the first right into Hatton Road the ground is on the right about 9 minutes' walk just past the Social Club walk through the gates and up the lane to the ground.

Admission

Adults £9 OAP's/Students £7 Under 16's £3 Under 12 Free



Ground - Spelthorne Sports Club, 296 Staines Road West, Ashford Common, TW15 1RY Telephone - 01932 783625 Founded - 1922 Capacity: 1,500 (50 Seated) Team Nickname: The Spelly Year Ground Opened: 1922 Shirt Sponsors: Kit Manufacturer: First Team Colours: Dark Blue & Sky-Blue Shirts, Blue Shorts, White Socks Second Team Colours: All White Shirts, Shorts, Socks Programme: £2

Driving to the Ground



Take the M25 to Junction 12 and join the M3 and then exit junction 1 on the M3 then at the roundabout take the first exit and the ground is 300 yards on the left and the entrance is just past the bus stop with a moderate amount of parking.





Train to **Sunbury Railway Station** and walk up to Green Road at the North bound stop and take the **Transport for London 216**, **buses** to Norman Road walk down to the lights then cross the road turn right and the ground is on the right around 250 yards turn left and the ground is on the left.



Admission

Adults £9 OAP's/Students £7 Under 16's £3 Under 12 Free

# **Staines & Lammas**

Ground – Addlestone Moor Ground, Addlestone Moor, Addlestone KT15 2QH Telephone: 01932 422962 Founded: 1976 Capacity: 1,500 (100 Seated) Team Nickname: Lamas or Blues Year Ground Opened: 1976 (Abbey Rangers FC) Shirt Sponsors: Kitlocker Kit Manufacturer: Nike First Team Colours: All Blue Shirts, Shorts, Socks Second Team Colours: All Yellow Shirts, Shorts, Socks Programme: £2



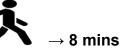
## Driving to the Ground



Take the M25 to junction 11 from the south take the third exit and from the North the first exit onto the A317 and at the next roundabout take the third exit onto Alderstone Moor and the ground is 100 yards in front

Public Transport & Walking





Take the train to **Addlestone Railway Station** then come out of the main entrance and turn left walk to the top of Station Road and then at the second roundabout cross the road take a

left into Woodburn Road and follow the path and the entrance to the ground is on the right just past the Woodburn Arms.



Admission

Adults £9 OAP's/Students £7 Under 16's £3 Under 12 Free

# Wembley

Ground - Vale Farm Watford Road Wembley HA0 3HG Telephone: 020 89048169 Nickname: The Lions Founded: 1945 Capacity: 2,500 (250 Seats) Year Ground Opened: 1945 Shirt Sponsors: FM Kit Manufacturer: Macron First Team Colours: All Red Shirts, Shorts, Socks Second Team Colours: All Yellow Shirts, Shorts, Socks Programme: £2

#### Driving to the Ground



Go clockwise around the M25 and then down the M40. When you reach the A406 at Hanger Lane Gyratory (Hanger Lane Station) take the A4005 (Ealing Road) towards Sudbury & Harrow (Bridgewater Road). Stay on this road, following signs for Harrow until you reach the roundabout with the A404.



Take the second exit continuing towards Harrow and travel under the railway bridge past Sudbury & Harrow Road station. At the next roundabout take the second exit (Watford Road). Then take the second exit into the Vale Farm complex, and the ground is on the right-hand side. There is plenty of parking at the ground.



#### **Public Transport**



Train to **North Wembley Underground Station** and turn left and then walk through the park to the ground which is six minutes



Train to **Sudbury and Harrow Railway Station** and walk six minutes to the ground up just turn left out of the station and at the roundabout take the first right into Watford Road and the

ground the ground is first right up the lane to the Sports Centre just before take the lane at the bend to the ground before the sports centre.

**Admission Price** 

Adults £9 OAP's/Students £7 Under 16's £3 Under 12 Free

# Westside

Ground –Wibbandune Sports Ground, Robin Hood Way, Wimbledon London SW20 0AA Telephone - 0208 942 8062 (and Fax) Nickname: Side Founded: 1996 Capacity: 2,000 (120 Seated) Year Ground Opened: 1874 Shirt Sponsors: Metivity Kit Manufacturer: EVP First Team Colours: Shirts, Shorts, Socks Second Team Colours: White Shirts, Black Shorts, White Socks Programme: £2



#### **Driving to the Ground**



Take the M25 to junction 10 and take the first exit at the roundabout then head north on the Portsmouth Road (A3) past the Coombe Lane interchange and the ground is situated 800

yards past this junction on the right near a footbridge. However, you have to drive a further mile or so for the turn off marked A3 South (Portsmouth Road) and come back on yourself by taking the fourth exit at Putney Village roundabout to access the ground by staying in the inside lane and indicate early as the turn in to the ground is pretty sharp. Parking on the ground is limited however, so you may prefer to park on the opposite side of the A3 and use the footbridge.



From the North join the M25 anti clockwise and take it to Junction 10 and take the third exit and follow the directions above.





and take **London Transport 265 bus** to the ground then walk turn left and follow the path to the ground which is on the left.

**Admission** 

Adults £9 OAP's/Students £7 Under 16's £3 Under 12 Free



Ground - Holloways Park Slough Road Beaconsfield, HP9 2SG Telephone: 01494 676868 Nickname: The Royalists Founded: 2011 Capacity: 4,500 (450 Seats) Year Ground Opened: 1925 (Beaconsfield United FC) Pitch Size: 102 x 69 yards Shirt Sponsors: Thames Kit Manufacturer: Errea First Team Colours: Red & White Cross Shirts, White Shorts, Red & White Socks Second Team Colours: All Green Shirts, Shorts, Socks Programme: £2



## Driving to the Ground



Take the M40 to Junction 2 from the South first exit from the North third exit travel down to the light then take a right and go back the way you came and the ground is on the left with plenty of parking





Train to **Slough Railway Station** go out of the main entrance out onto Wellington Street and from Stop G take the **First in Berkshire X74 bus** to Beconsfield Services and the ground is on the left down the lane on the right

#### Admission

Adults £9 OAP's/Students £7 Under 16's £3 Under 12 Free

# **Woodley United**

Ground – Scours Lane Tilehurst Reading RG30 6AY Telephone - 0118 9453555 Nickname: The Royalists Founded: 1904 (Merged with Hammers and United in 2014) Capacity: 2,000 (150 Seats) Year Ground Opened: 1966 (Reading Town FC) Shirt Sponsors: My Energy Kit Manufacturer: Umbro First Team Colours: Blue Shirts, Grey Shorts, Blue Socks Second Team Colours: All White Shirts, Shorts, Socks Programme: £2



## Driving to the Ground



Come off Junction 12 of the M4 head along the A4 towards Reading, take a left onto Langley Hill and follow it all the way up onto Park Lane, continue onto School Road past the Tilehurst shops and then down onto Kentwood Hill. At the bottom of the hill take a right onto the Oxford Road towards Reading and just past the Waitrose Shop you need to take a left into an industrial estate and under the railway bridge and the ground will be in front of you to your right.





Train to **Reading Railway Station** then walk straight up to Friar Street, Stop FE and get **Reading Bus Sky blue 16 bus** to Norcot, 781 Cold Store and its 6 minutes to the ground. You walk back and turn left into Scours Lane over the Railway Bridge and turn right and the end of the lane is the ground beside the cricket ground.

## Admission

Adults £9 OAP's/Students £7 Under 16's £3 Under 12 Free